Envision PALMDALE 2045

Joint GPAC Meeting #14/Community Workshop

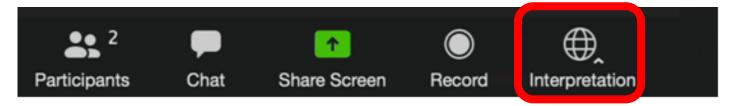
July 15, 2021 | Policy Frameworks Series: Land Use, Housing, and Mobility (**PART 1**)

Please be advised that this meeting is being recorded

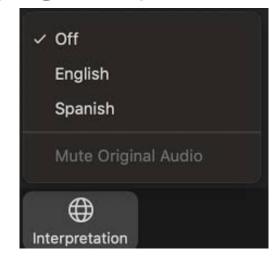
Spanish Interpretation & Raise Hand Function

• In your meeting controls, click **Interpretation**





Click the language that you would like to hear.



• (Optional) To hear the interpreted language only, click Mute Original Audio.

- Click Raise Hand in your meeting controls "or
- Press*9 on the phone line
- To lower your hand, click Raise Hand in your meeting controls.



Agenda

- Welcome & GPAC Roll Call
- Pledge of Allegiance
- GPAC Meeting #13 Minutes approval
- Policy Frameworks Background
- Topic Context Land Use and Housing
- Small Group Discussion
- Public Comment
- Next Steps



Please be advised that this meeting is being recorded

Introductions

- Carlene Saxton, Director of Economic & Community Development
- Megan Taggart, Planning Manager
- Benjamin Fiss, Senior Planner

- Simran Malhotra, Principal (R+A)
- Troy Reinhalter, Associate (R+A)
- Aram Kamali, Intm. Planner (R+A)
- Veronica Tam, Principal (VTA)
- Holli Safran, Planner (VTA)



Roll Call - GPAC Members

- Tony Avila
- Juan Blanco
- Lourdes T. Everett
- Colby Estes
- Laura Gordon
- Theresa Hambro
- Matthew Harris

- Aurora Hernandez
- Pat Hunt
- Sheri Kaneshiro
- Teri Lamping
- Deborah Rutkowski-Hines
- Jason Zink



Pledge of Allegiance



I pledge allegiance to the flag of the United States of America

and to the Republic for which it stands, one Nation under God, indivisible, with liberty and justice for all.

GPAC Meeting #13 Minutes

Motion to approve or deny?

POLL



What You Need to Know: Questions and Comments

Questions and Comments

- We will be pausing during the presentation to answer questions
- There will be additional opportunities after the presentation to provide comments
- Public comment will take place at the end of the meeting
- Send additional questions or comments to generalplan@cityofpalmdale.org





What is a General Plan?

"Vision about how a community will grow, reflecting community priorities and values while shaping the future."

- Long-term policy document to guide the future actions in Palmdale
- Establishes the **City's vision** for the next 25 years
- Preserves and enhances community strengths
- Addresses a number of topics of concern
- Enables the community to come together to develop a shared vision for the future

What is a General Plan?

A General Plan is like a road map for the future of Palmdale



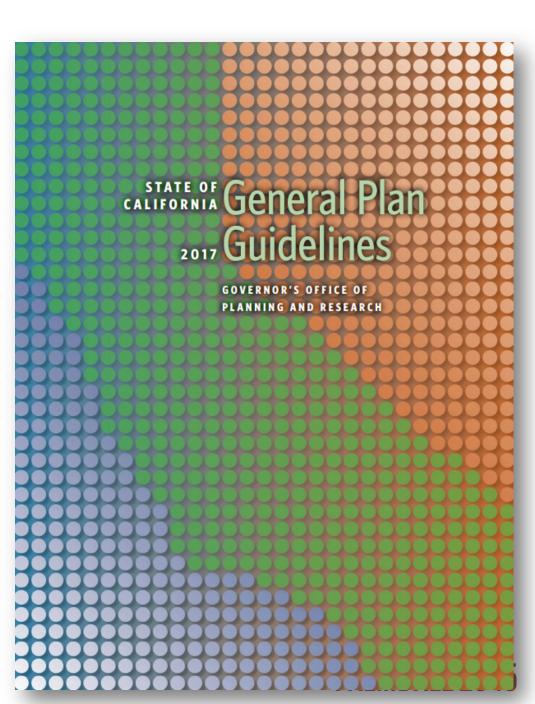
General Plan Requirements

Required Elements

- Land Use
- Circulation
- Housing
- Conservation
- Open Space
- Noise
- Safety
- Air Quality
- Environmental Justice

Additional Considerations

- Community Design
- Equitable and Resilient Communities
- Healthy Communities
- EconomicDevelopment
- Climate Change
- Military Readiness



Major Vision Themes



Unified + welcoming



Vibrant Downtown



Diverse, high-quality jobs



Resilient local economy



Safe + healthy community



Quality medical + mental healthcare



Housing options for all stages of life + ability



Quality + accessible education



Preserve natural setting



Forefront of transportation Innovation

What are policy frameworks? And what do they include?

- Major topics that make up Elements of the General Plan
- An interim step in developing General Plan Elements
- An opportunity for community input on development of goals and policies
- Your participation and feedback is critical!

Safety,
Infrastructure,
& Hazards

June 17th

Resilience,
Sustainability,
& Climate
Change

June 30th

Land Use, Housing, and Mobility

Tonight and July 28th

Economic
Development &
Military
Readiness

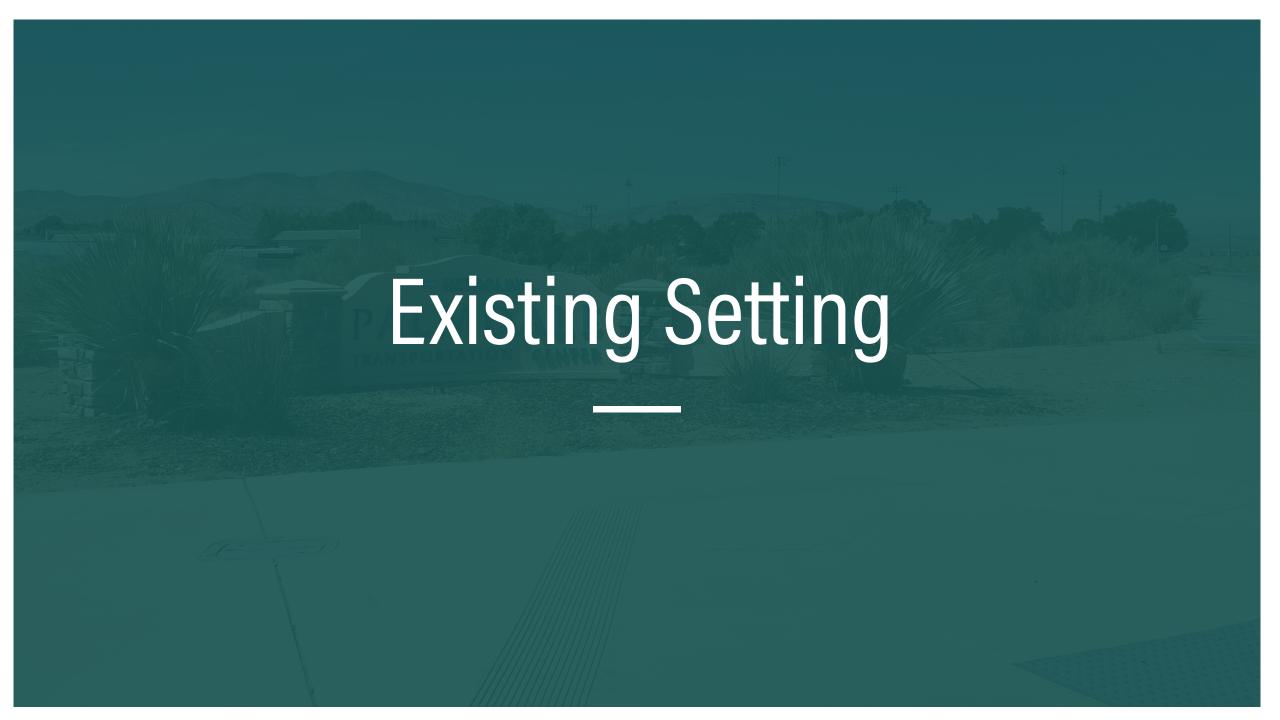
August 5th

Health,
Environmental
Justice, Equity,
Parks, & Public
Facilities

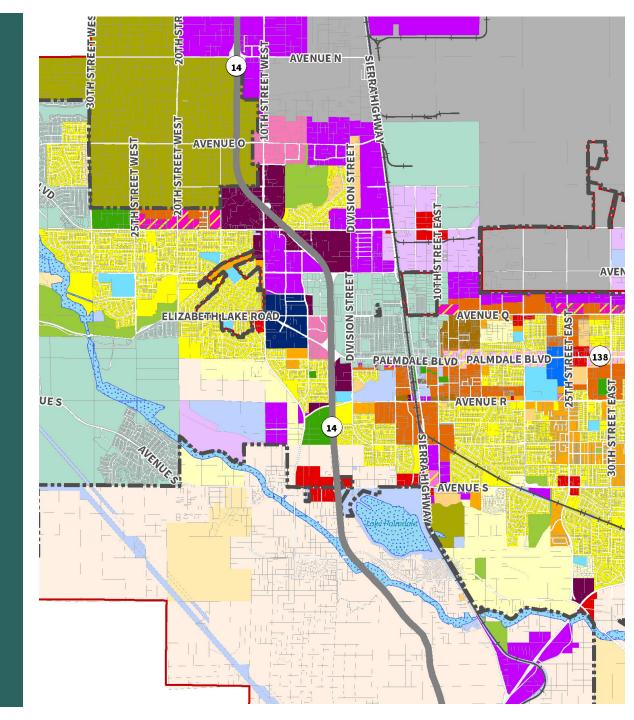
August 11th







Land Use Background



What is the Land Use Element?

- Required component of a General Plan in California
- Roadmap for future change and development in Palmdale
- Accommodates growth while preserving and enhancing key City attributes
- Covers topics such as:
 - Creating a Complete Community
 - Updating land use map with new designations
 - Supporting and expanding Downtown Palmdale
 - Preserving existing residential neighborhoods while expanding housing options
 - Creating new mixed use, commercial, and industrial areas
 - Encouraging new health & wellness and educational areas
 - Proposing Village Centers and multiuse nodes



Preferred Land Use Engagement Process

Stakeholder
Meetings and Focus
Groups
(2019)



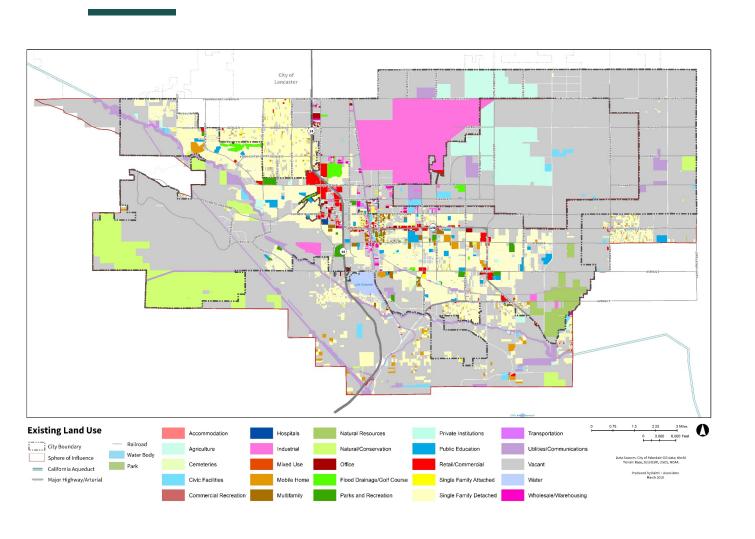
Land Use Alternatives Meetings + Survey (2020)

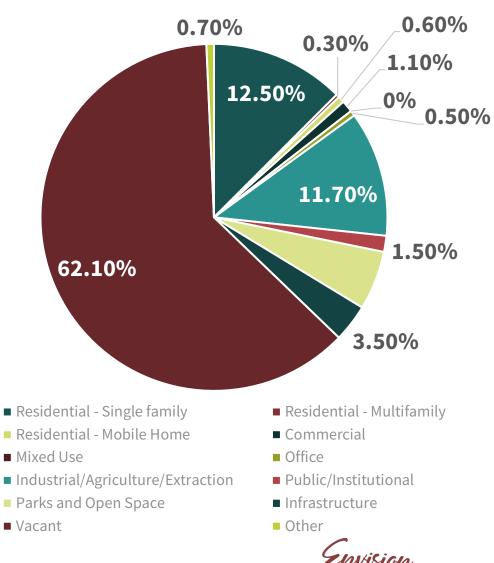


Preferred Land Use Map Meetings + Survey (2021)

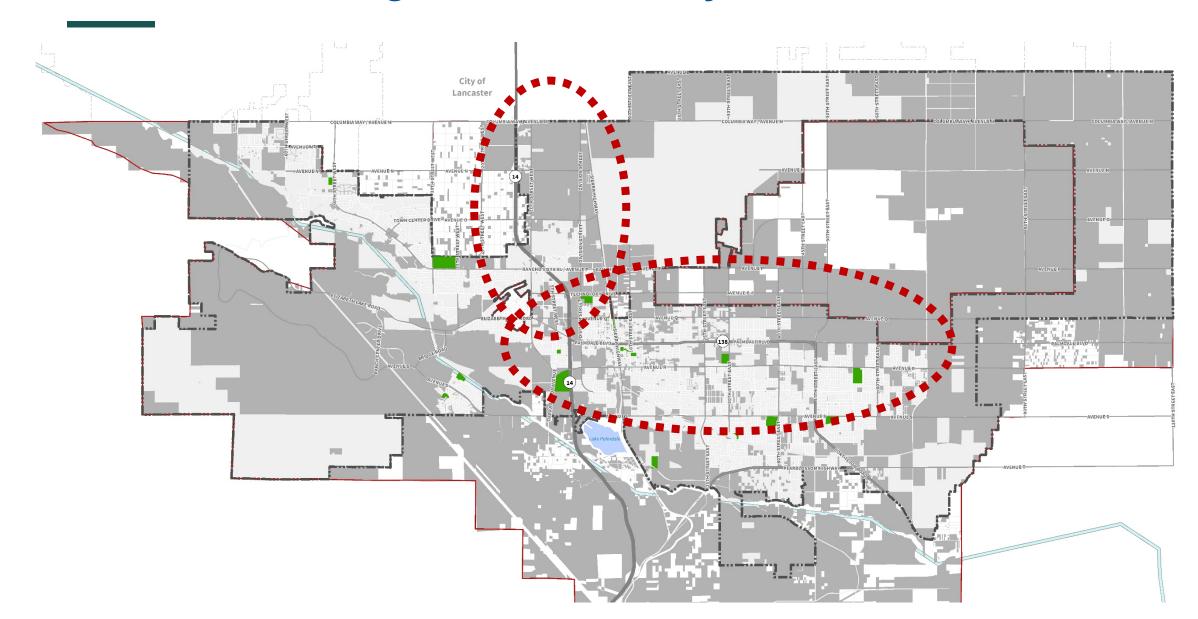


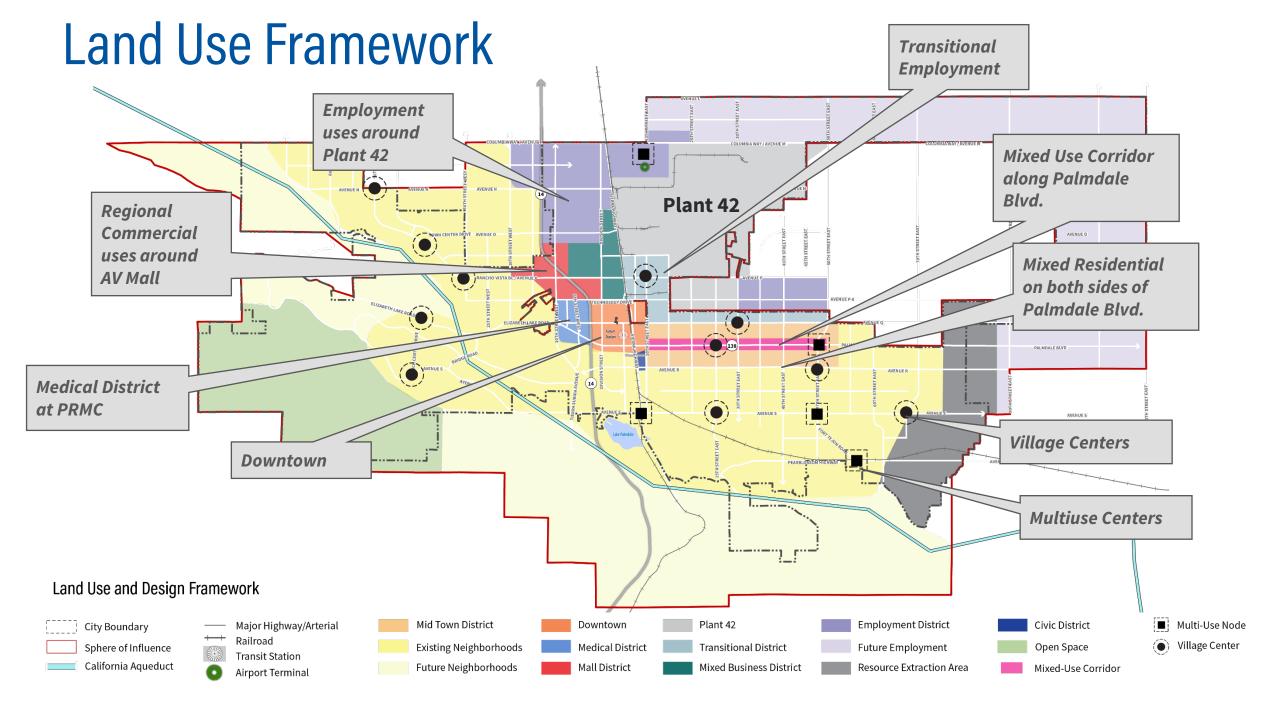
Existing Land Use (What's on the ground)

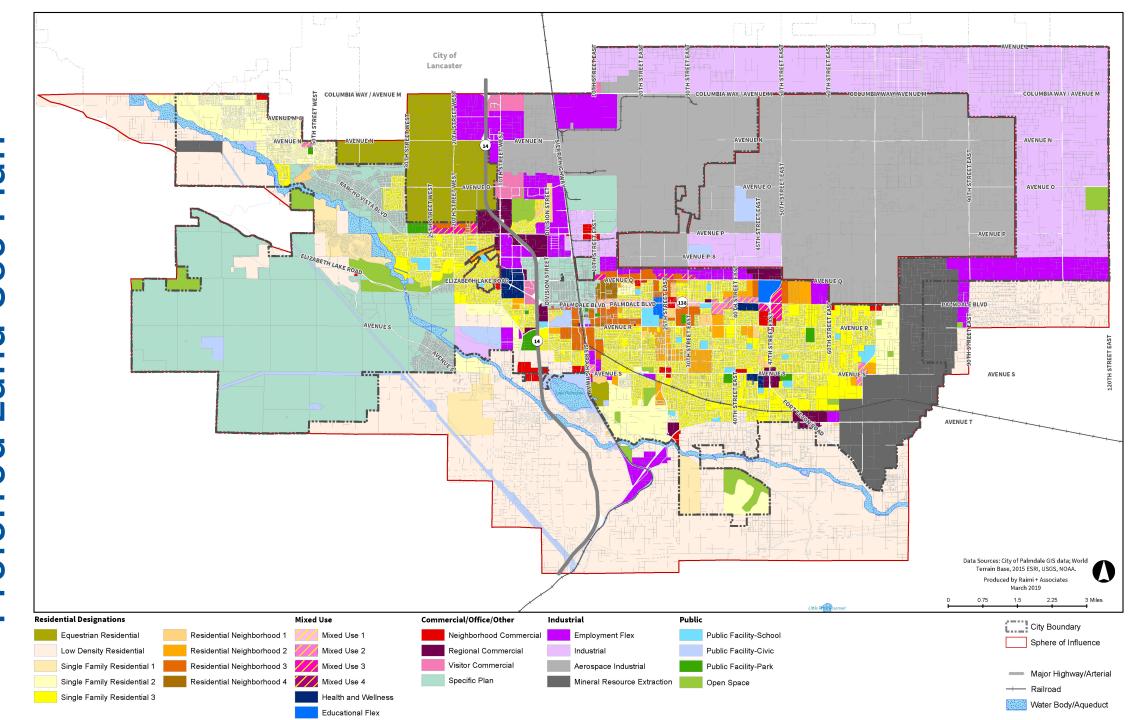




Areas of Change and Stability







Topics To Be Addressed in the Land Use Element

Housing

Employment

Health and Equity

Economic Development

Community Design

Transportation and Active Transportation

Education and Medical Uses

Specific Plans



Existing Land Use Plans and Programs

- 1993 General Plan Land Use Element
- 12 Adopted Specific Plans
- Downtown Revitalization Plan
- Avenue Q Feasibility Study and Complete Streets Plan (ongoing)
- Transit-oriented Development Land Use Framework Plan
- County of Los Angeles Antelope Valley Area Plan




Land Use Feedback from Community Engagement

- Improved connections to nature; trails and open space
- More neighborhood parks
- More entertainment options
- Decrease commutes, offer more local job opportunities
- More healthcare and educational opportunities
- Better distribution of goods and services across town
- Balance rural areas and future downtown environment
- Ability to walk, bike or use transit to key destinations





Housing Background



What is a Housing Element?

- An assessment of the City's housing needs and how best to accommodate the needs of existing and future residents
- Must be updated every 8 years and adopted by statutory deadline
- SCAG Region deadline: October 15, 2021 (with 120-day grace period)
- Must be reviewed by the State Department of Housing and Community Development (HCD) for compliance
- 2021-2029 (Sixth Cycle) Housing Element



Housing Element Requirements

- Provide a variety of housing types for all income groups (SB 1226, SB 1069, AB 2299, AB 2406, AB 68, AB 587, AB 670, AB 671, AB 881, SB 13, AB 101)
- Assist in the development of lower and moderate-income housing (SB 166, SB 330, SB 1397)
- Remove constraints to housing (SB 330, SB 35, AB 1485)
- Conserve and improve existing housing (ADU bills SB 1226, SB 1069, AB 2299, AB 2406, AB 68, AB 587, AB 670, AB 671, AB 881, SB 13; Supportive housing AB 2162; Housing homeless AB 101)
- Promote fair housing (AB 686, HUD rules)



Housing Background

- 2021 Median Income for a 4-person household in Los Angeles County is \$80,000
- 41% of households in Palmdale are of moderate or above moderate income
 - High number of renters are of lower income
 - Renters are more likely to be cost burdened (pay more than 30% income on housing)
- Nearly 80% of the City's housing units are single-family detached homes



Topics To Be Addressed in the Housing Element

Housing Options

Housing Constraints

Fair Housing

Regional Housing Needs

New Housing Laws



Existing Housing Plans and Programs

- 2014 Housing Element
- Rental assistance
 - Section 8 through the Housing Authority of the County of Los Angeles
 - Tenant-Based Rental Assistance Program
- Affordable housing development, preservation, and homeownership (Consolidated Plan 2015-2019)
 - CDBG and HOME funds
 - Single family and multi-family new construction/rehabilitation, assistance for first-time homebuyers
 - Meta Housing for Artists (160 units); Wright Brothers Court (150 units)
- Palmdale's Plan to Prevent and Combat Homelessness (2018)
 - Preserve and promote development of affordable housing for homeless families and individuals



Housing Feedback from Community Engagement

- Desire for more housing types (condos, townhomes, walk-ups, etc.)
- Housing that supports all stages of life (young professionals, families, retirees, etc.)
- Desire for more housing to support the people who work in the City
- Need for a greater diversity of housing types
- Desire for more jobs to support the people who live in the City
- Recognize that the economy should expand and diversify
- Provide adequate infrastructure to support new development







An Interim Step

- Initial ideas for policies and goals
- Not an exhaustive list ideas for your review and reaction
- Additional policies + measures will be included in the final Plan

Land Use, Community Design and Housing Policy Framework

Introduction

The City of Palmdale has embarked on a comprehensive update to its General Plan, called "Envision Palmdale 2045: A Complete Community," to create a forward-looking document that will serve as the blueprint for the City's vision through the year 2045. The goals, policies, and actions in the 2045 General Plan will serve as a compass for decision-makers and will shape future City plans and actions. This revised document will replace the 1993 General Plan.

This land use and urban design policy framework is an interim step in the General Plan Update process prior to drafting the elements. This framework highlights key outcomes and performance metrics and includes a draft policy framework that includes goals, policies, and implementation activities. This policy framework was developed by compiling feedback from community members, General Plan Advisory Committee members, Planning Commission, and City Council. This framework synthesizes critical issues and policy approaches by describing key strengths and opportunities, challenges, and threats.

Where We Are Now

The following section highlights strengths, opportunities, challenges, and threats that have been identified by the planning team throughout the course of the General Plan update process, as well as input heard from community members, that have shaped the Land Use policy framework.

Strengths. The natural environment is one of the most defining characteristics of
Palmdale. Community members exude pride and appreciation for the open space and
mountain views in Palmdale, expressing the desire for continued preservation through the
General Plan Update. Many community members speak to the small-town atmosphere in
Palmdale, which is unique for a community of over 150,000 people. Palmdale's
comparatively affordable housing allows residents a chance for homeownership. In
addition to Palmdale's physical characteristics, it is home to some of the most innovative

Framework Structure

Outcomes

- Statement describing where we want to be
- in 2045 as a community

Goals

- A general expression of community
- values / direction

► Policies + Implementation Measures

Policies: A specific statement that guides decision-making

Implementation Measures: Action, partnership, or program that carries out a policy

Performance Metrics/Targets

Used to measure progress towards implementation

POLL

Balanced Jobs and Housing Growth

Promote mixed income and affordable housing

Walkable, complete, "20-Minute"
Neighborhoods

Transit-Oriented
Community around
the Station

More Housing Options, Especially Downtown

Expansion of Aerospace, Light Industrial, Film, & Office Uses



Land Use and Housing Performance Metrics



Jobs/Housing Balance

Relationship between total jobs located in the City and total occupied housing units



Neighborhood Amenities

Percent of homes within walking distance of commercial retail and daily services (20 minutes or less)



New Station Area Community

Number of housing units built in the Palmdale Transit Area Specific Plan



Employment-Generating Land Uses

Net new square footage of industrial, film, and office use



Land Use Goals Overview

Complete Neighborhoods

Reconceive Antelope Valley Mall

Activated Palmdale Boulevard

Improved Economy
with more jobs
through
Industrial/Office Uses

Urban Core Infill

Educational Districts

Health and Wellness Districts

Plant 42 Buffer

Village Centers

Maintain Rural Character

Improved Connectivity in Existing Neighborhoods

Range of Housing Opportunities/Types



Complete Neighborhoods

- Facilitate construction of new mixed-use
 neighborhoods that are well connected to
 services, transit, amenities, public buildings, and
 parks and recreational facilities
- Maintain and expand public facilities, including schools, libraries, utilities, and recreational spaces
- Ensure Specific Plans are implemented with timely construction of neighborhood and/or community parks
- Establish neighborhood services in new Village
 Centers when developing Specific Plan areas
- Promote opportunities for childcare and pre-K
 facilities in Village Centers and encourage these

- uses in the Educational Flex designation
- Improve walk, bike, and transit travel within existing neighborhoods
- Use grid-like or modified grid street networks
 (except where topography necessitates another layout)







Urban Core Infill

- Direct future growth to areas closer to the center of the city
- Establish standards to protect residents, property, and infrastructure systems from damage from environmental constraints or hazards such as wildfire or flooding
- Provide incentives for development that is close to existing residents and municipal services/utilities
- Encourage development proposals for in areas
 which are functionally connected to developed
 portions of the City, have available
 infrastructure, and do not have significant
 topographic or jurisdictional barriers, or other
 similar constraints





Village Centers

- Support a network of vibrant mixed-use activity centers located throughout the City to create 20minute "complete" neighborhoods
- Provide a mix of residential uses and daily goods and services within the Village Centers Implement new mixed-use land use designations to support Village Centers
- Consider design strategies that enhance unique identity for each of the Village Centers
- Introduce new public gathering places such as publicly accessible plazas or courtyards
- Create appropriate transitions to existing residential neighborhoods
- Improve walk, bike, and transit access to Village Centers, by connecting to the larger pedestrian and bicycle networks









Education, Health, and Wellness

Education

- Attract a mix of educational type uses like trade schools, public and private higher education facilities, and satellite campuses, along with supporting uses in a campus-like setting, prioritizing pedestrian and bicycle mobility and providing public open spaces
- Encourage the formation of two education districts:
 - Near Antelope Valley Community College and Palmdale High School (Palmdale Boulevard and 25th Street East); and,
 - North of Palmdale Boulevard and west of 47th Street East
- Allow supportive retail, offices, and housing

Health and Wellness

- Allow and encourage a mix of public and private medical, health, and wellness uses
- Expand upon the existing Palmdale Regional Medical Center (Palmdale Boulevard and 10th Street West)
- Create two new health and wellness districts:
 - Along Palmdale Boulevard and 40th/45th Streets East
 - Adjacent to Kaiser Permanente (East Avenue S and 45th Street East)







Land Use Goals Recap

POLL

Complete Neighborhoods

Reconceive Antelope Valley Mall

Activated Palmdale Blvd.

Improved Economy
with more jobs
through
Industrial/Office Uses

Urban Core Infill

Educational Districts

Health and Wellness
Districts

Plant 42 Buffer

Village Centers

Maintain Rural Character

Improved Connectivity in Existing Neighborhoods

Range of Housing Opportunities/Types



Housing Goals Overview

Promote a Variety of Housing

Facilitate Housing for Special Needs Households

Mitigate Local Government Constraints

Promote Equal Housing for All

Preserve and Improve Existing Affordable Housing

Address Needs of Homeless Persons

Increase Handicapped Access

Promote Neighborhood Versatility



Promote a Variety of Housing

- Encourage a variety of housing types such as single-family attached (townhomes), multifamily units, planned unit developments, mixed-use housing, and other housing types to fulfill regional housing needs
- Encourage the development of new affordable units through the provision of incentives
- Encourage the development of housing that is affordable to lower income groups in areas well served by public transportation, schools, retail and other services
- Encourage the production of housing for all segments of the City's population, including all income levels and those with special needs

Legislation to be addressed:

- Update of ADU Ordinance
- Update of Density Bonus Ordinance





Facilitate Housing for Special Needs Households

- Permit a variety of housing types for seniors including dependent housing units and congregate housing with supportive services
- Recognize the unique characteristics of elderly and disabled households and address the special needs of these households
- Establish and maintain standards for units designated as senior units to ensure that they are accessible and convenient for older persons and persons with disabilities

Legislation to be addressed:

 Amend the Zoning Ordinance as necessary to comply with State Laws on special needs households





Mitigate Local Government Constraints

- Assess financial impacts of zone changes on housing affordability
- Assess feasibility of land use concessions and fee reductions to make new housing more affordable
- Revise the Zoning Ordinance when necessary to remove constraints in compliance with State law

Legislation to be addressed:

Amend the Zoning
 Ordinance as necessary



Promote Equal Housing for All

- Ensure that mixed income housing is focused in areas that have access to transit and resources, specifically in Residential Neighborhoods designated RN2 and above and all the Mixed-Use Districts
- **Provide fair housing services** that include public information, counseling and investigation

Legislation to be addressed:

 Address fair housing issues through actions as required by the new AFFH guidelines (SB 686)







New and Updated Housing Element Programs

• Fair Housing (SB 686)

- Fair Housing issues identified as a part of the new Affirmatively Furthering Fair Housing requirement must be addressed by meaningful City actions that focus on:
 - Education and enforcement, anti-displacement, new opportunities, mobility, and place-based strategies for neighborhood improvements

By-Right Approval of Projects with 20% Affordable Units

- General Plan Land Use Policy will be adopted after October 15, 2021 (statutory deadline of Housing Element update)
- Sites to be redesignated/rezoned for housing for lower income RHNA subject to by-right approval if projects include 20% affordable units for lower income



New and Updated Housing Element Programs

- Affordable Housing and Housing for Special Needs Groups
 - Zoning Ordinance amendments to address housing options for special needs groups pursuant to new State Laws
 - Emergency Shelters parking based on staff level
 - Low Barrier Navigation Center housing for the homeless while waiting to be transitioned to permanent housing
 - Affordable Housing Streamlined Approval SB 35 processing



POLL

Promote a Variety of Housing

Facilitate Housing for Special Needs Households

Mitigate Local Government Constraints

Promote Equal Housing for All

Preserve and Improve Existing Affordable Housing

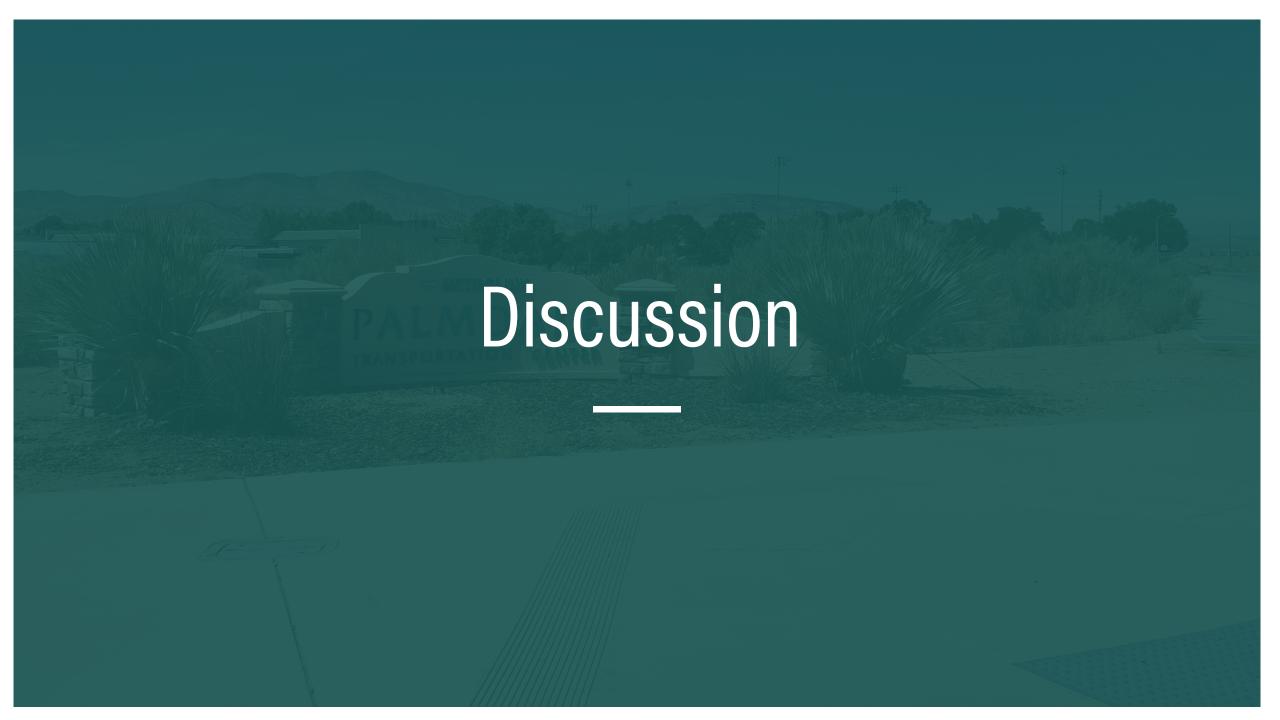
Address Needs of Homeless Persons

Increase Handicapped Access

Promote Neighborhood Versatility

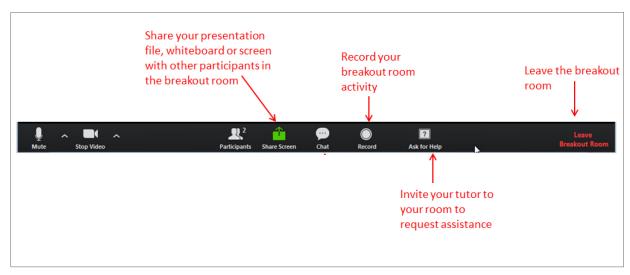


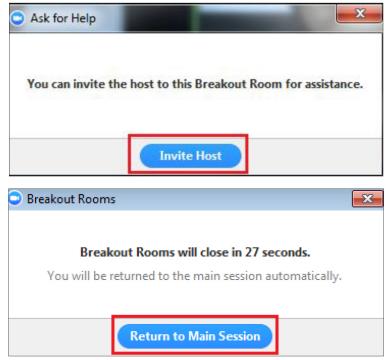




Breakout Rooms

- Breakout rooms allow participation from more people during a large meeting
- The meeting "host" will invite you and may set a timer, broadcast announcements, or pop-in to help
- "Participant" controls looks very similar to those in main session
- Brief disconnection then reconnected into the new breakout room

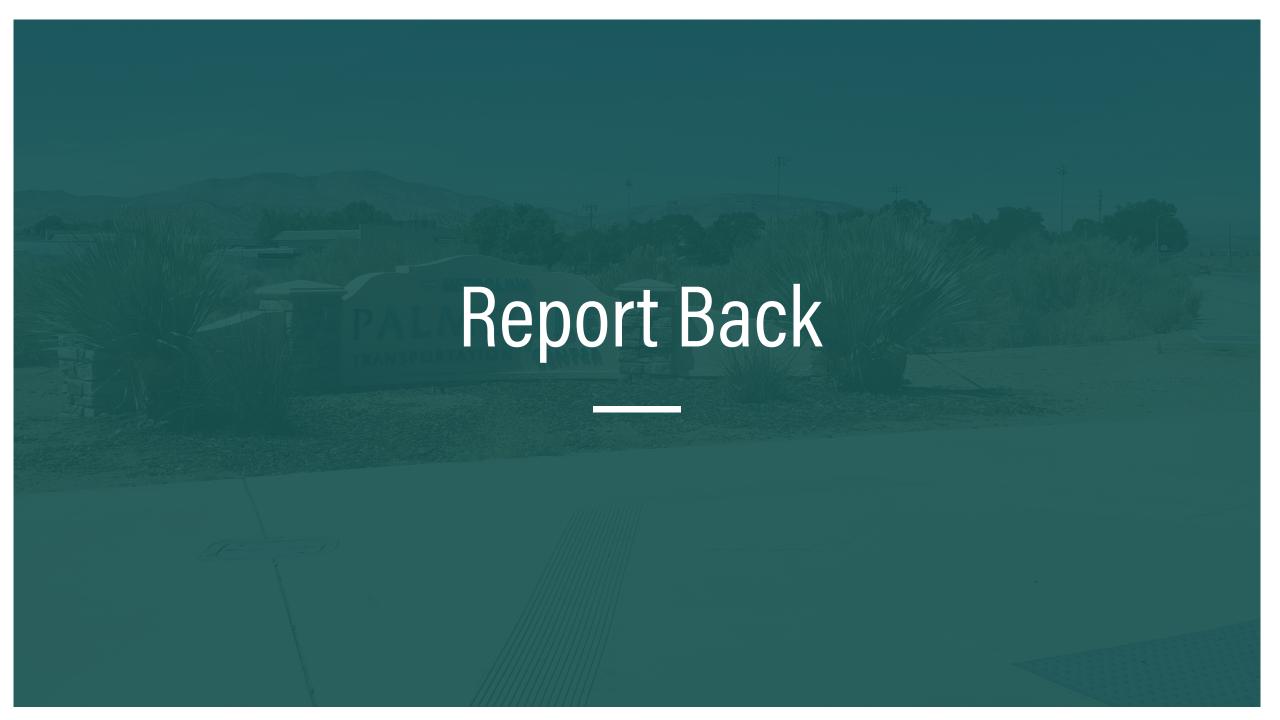




Small Group Instructions

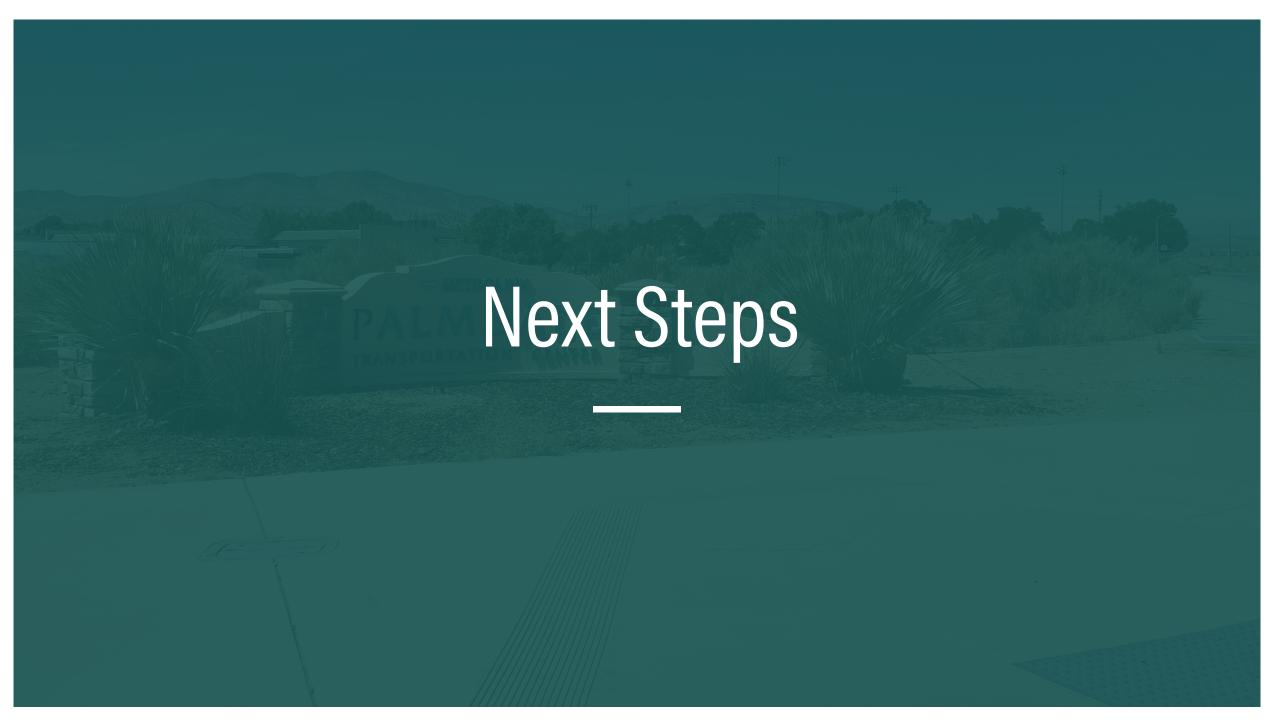
- Introductions
- Questions for clarification
- Discuss each question (5-15 min each)
 - Are there any outcomes we should consider?
 - Are there any policy ideas that we should consider?
 - Of the policy ideas, which resonate the most?
 - Is there anything else you'd like to share about these topics?
- Consensus is NOT required
- Facilitator will record all comments





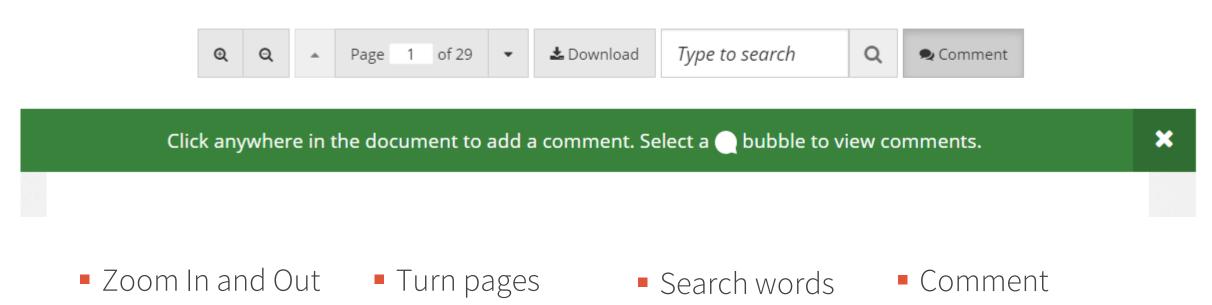


You can also email generalplan@cityofpalmdale.org



Ongoing Feedback

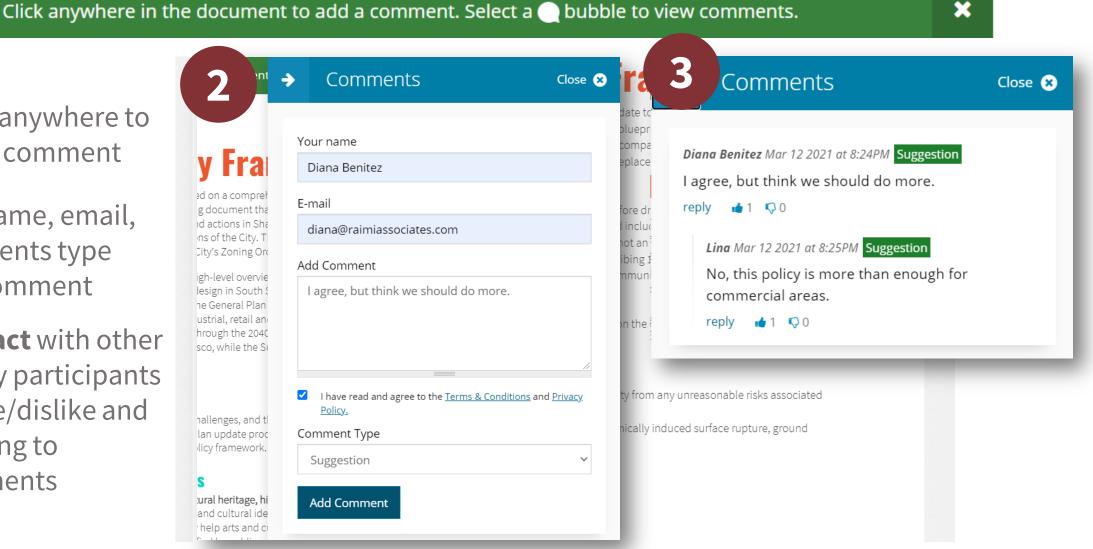
Policy Frameworks will be available on the website to provide direct feedback





Policy Framework - Comments

- 1. Click anywhere to add a comment
- 2. Add name, email, comments type and comment
- **Interact** with other survey participants by like/dislike and replying to comments



Upcoming Policy Framework Meetings

All Meetings will be virtual from 6:30-8:30 pm

- Wednesday, July 28th Land use, mobility, and housing Part 2
- Thursday, August 5th Economic development and military readiness
- **Wednesday, August 11th** *Health, environmental justice, equity, parks* + *public facilities*



Upcoming Events and Next Steps

Mar - Nov 2021

Jun - Aug 2021

Sep - Dec 2021

Jan - May 2022

Prepare Draft General Plan + EIR
Preparation

Plan + EIR
Plan + EIR
Workshops

Prepare Draft General Plan

Adoption of the General Plan



Thank you!

City of Palmdale

Phone

661-267-5200

Email

generalplan@cityofpalmdale.org