# Envision PALMDALE 2045

## Joint GPAC Meeting #15/Community Workshop

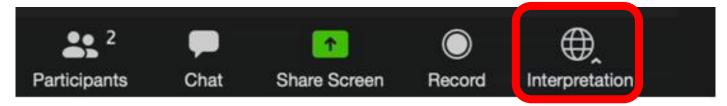
July 28, 2021 | Policy Frameworks Series: Land Use, Mobility, and Housing (PART 2)

Please be advised that this meeting is being recorded

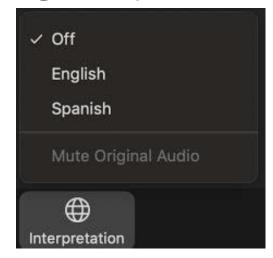
## **Spanish Interpretation & Raise Hand Function**

• In your meeting controls, click **Interpretation** 





Click the language that you would like to hear.



• (Optional) To hear the interpreted language only, click **Mute Original Audio**.

- Click Raise Hand in your meeting controls
- Press\*9 on the phone line
- To lower your hand, click
   Raise Hand in your meeting controls.



## Agenda

- Welcome & GPAC Roll Call
- Pledge of Allegiance
- GPAC Meeting #14 Minutes approval
- Policy Frameworks Background
- Topic Context
- Group Discussion
- Public comment
- Next Steps



## **Introductions**

- Carlene Saxton, Director of Economic & Community Development
- Megan Taggart, Planning Manager
- Benjamin Fiss, Senior Planner
- Drew Pletcher, Deputy City Attorney

- Simran Malhotra, Principal (Raimi + Associates)
- Melissa Stark, Senior Planner (Raimi + Associates)
- Meghan Weir, Principal (Nelson\Nygaard)
- Zach Zabel, Senior Associate II (Nelson\Nygaard)



## **Roll Call - GPAC Members**

- Tony Avila
- Juan Blanco
- Lourdes T. Everett
- Colby Estes
- Laura Gordon
- Theresa Hambro
- Matthew Harris

- Aurora Hernandez
- Pat Hunt
- Sheri Kaneshiro
- Teri Lamping
- Deborah Rutkowski-Hines
- Jason Zink



Pledge of Allegiance



I pledge allegiance to the flag of the United States of America

and to the Republic for which it stands, one Nation under God, indivisible,

with liberty and justice for all.

## **GPAC Meeting #14Minutes**

Motion to approve or deny?

**POLL** 

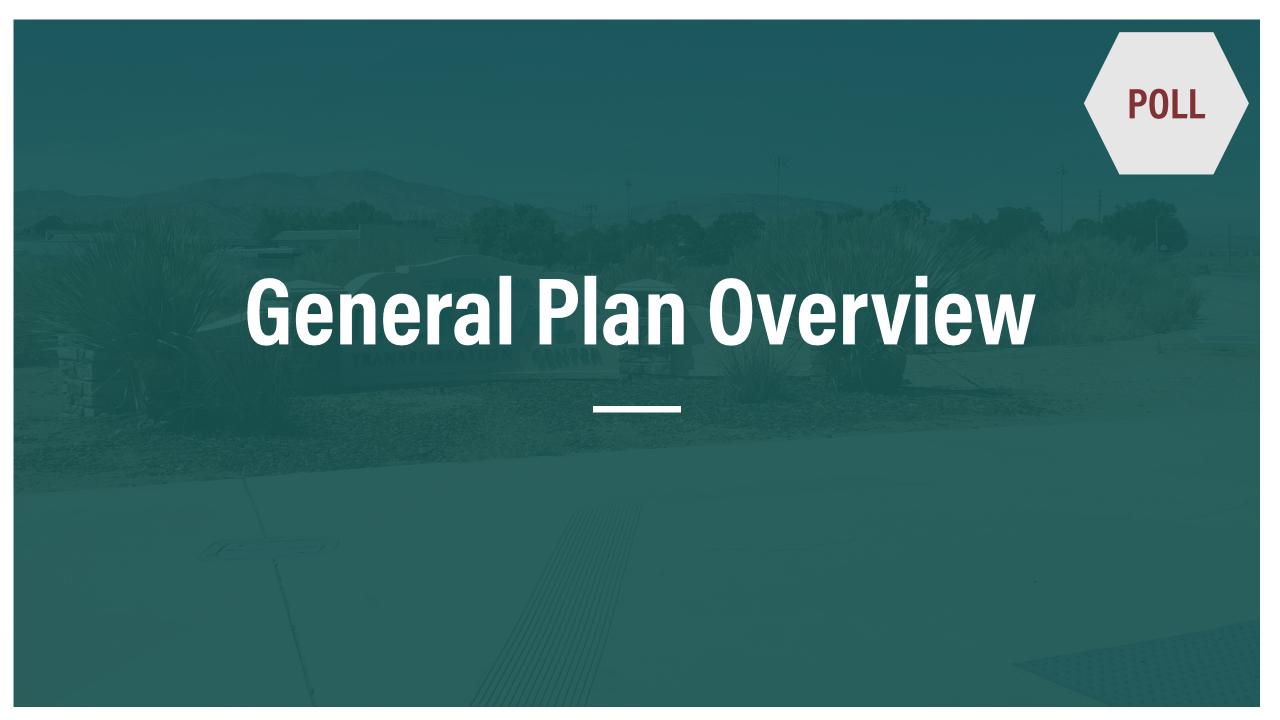


## What You Need to Know: Questions and Comments

#### **Questions and Comments**

- We will be pausing during the presentation to answer questions
- There will be additional opportunity after the presentation to provide comments
- Public comment will take place at the end of the meeting
- Send additional questions or comments to generalplan@cityofpalmdale.org






## **General Plan Requirements**

#### **Required Elements**

- Land Use
- Circulation
- Housing
- Conservation
- Open Space
- Noise
- Safety
- Air Quality
- Environmental Justice

## Additional Considerations

- Community Design
- Equitable and Resilient
   Communities
- Healthy Communities
- EconomicDevelopment
- Climate Change
- Military Readiness



## Palmdale 2045 Project Schedule



**COMMUNITY ENGAGEMENT** 



## What are policy frameworks? And what do they include?

- Major topics that make up Elements of the General Plan
- An interim step in developing General Plan Elements
- An opportunity for community input on development of goals and policies

Safety,
Infrastructure,
& Hazards

June 17th

Resilience,
Sustainability, &
Climate Change

June 30th

Land Use, Mobility, and Housing

Part 2 Tonight

Economic
Development &
Military
Readiness

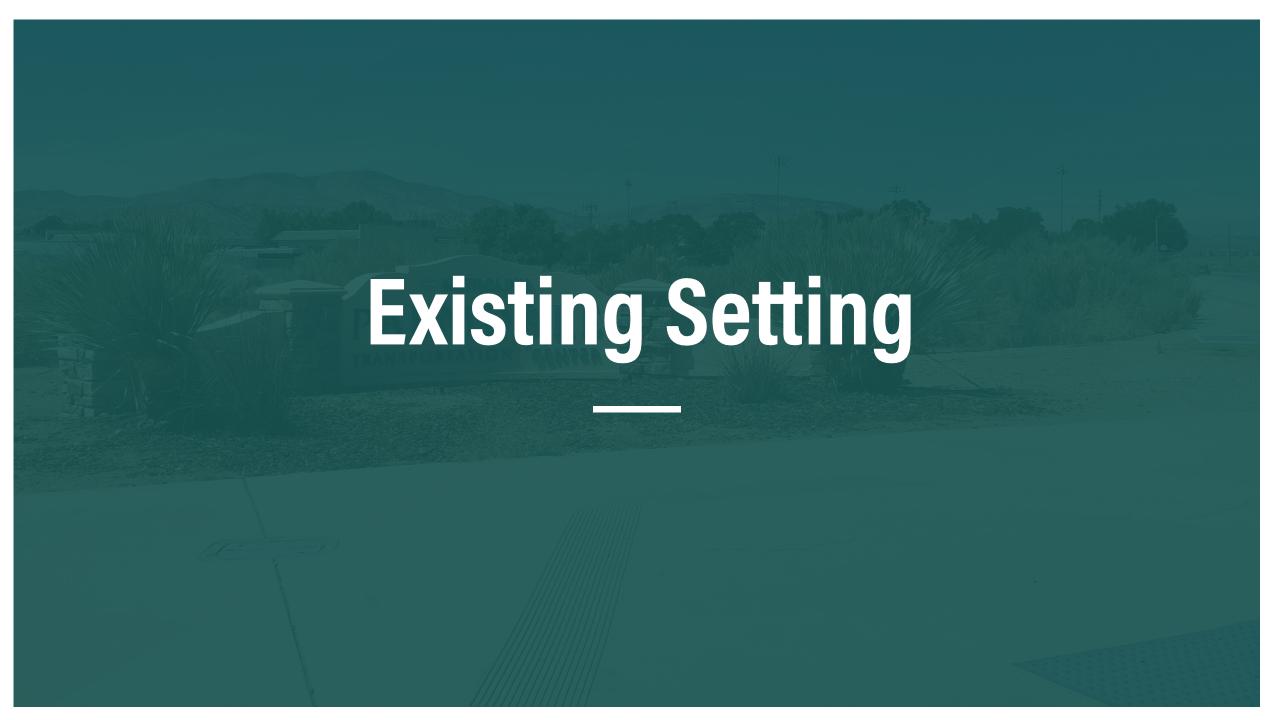
August 5<sup>th</sup>

Health,
Environmental
Justice, Equity,
Parks, & Public
Facilities

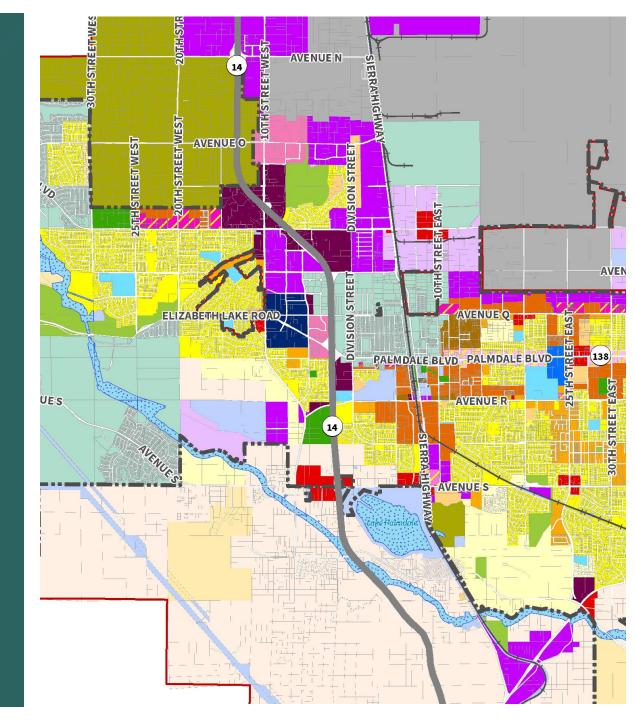
August 11<sup>th</sup>







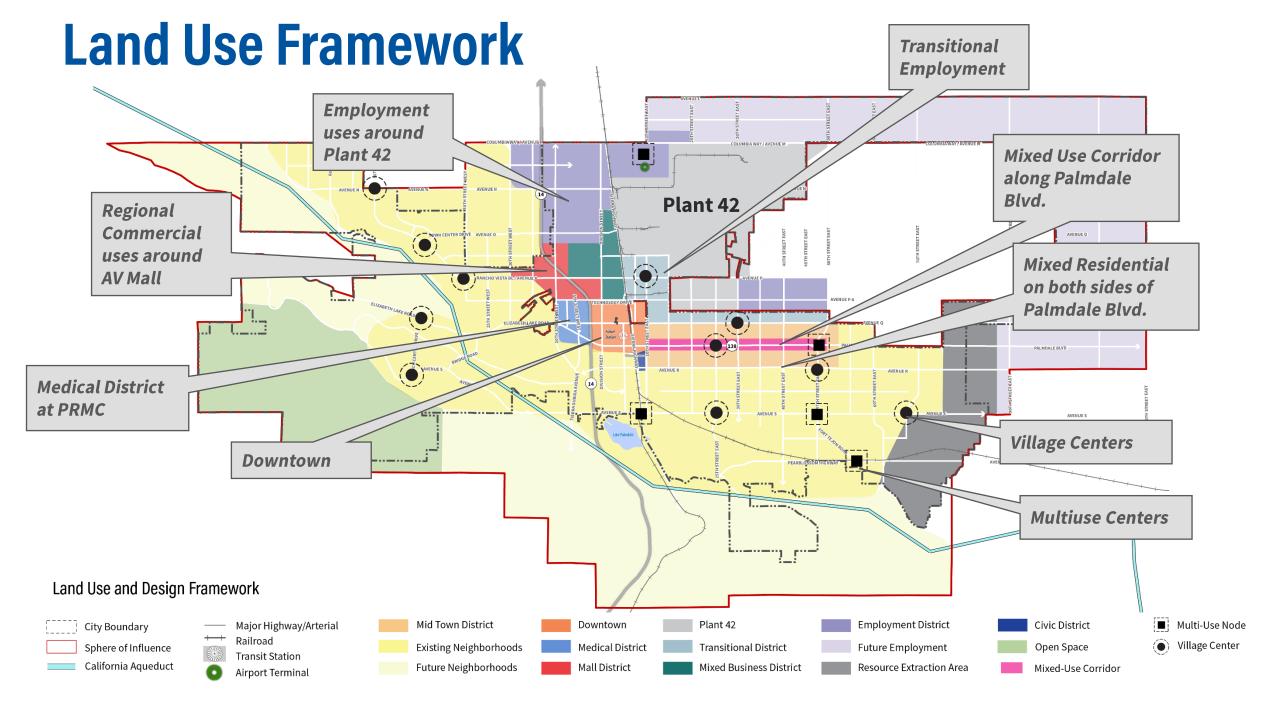
## Land Use Background

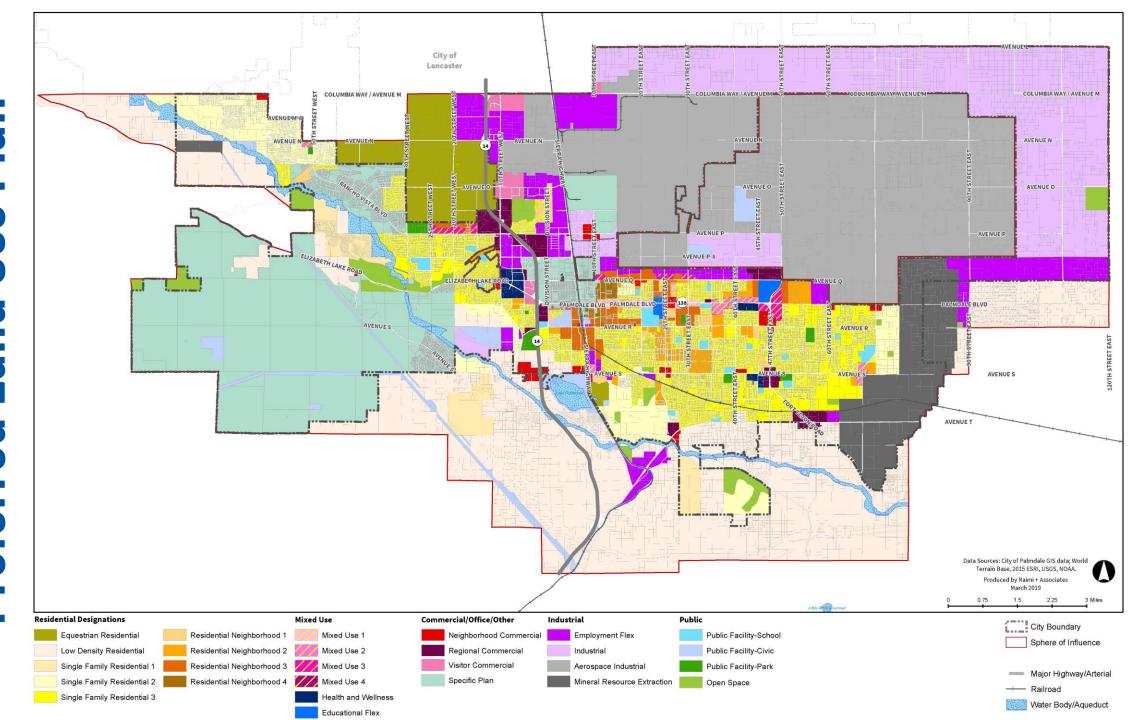


## What is the Land Use Element?

- Required component of a General Plan in California
- Roadmap for future change and development in Palmdale
- Accommodates growth while preserving and enhancing key City attributes







## **Topics To Be Addressed in the Land Use Element**

Housing

Employment

Health and Equity

Economic Development

Community Design


Transportation and Active Transportation

Education and Medical Uses

Specific Plans



## **Mobility Background**



## What is a Mobility Element?

State Code requires any Mobility Element update plan for a "balanced, multimodal transportation network that meets the needs of all users of streets, roads, and highways for safe and convenient travel in a manner that is suitable to context of the general plan"

- Long-term policy document to guide the future actions in Palmdale
- Establishes the City's existing and proposed transportation network for the next 25 years
- Directly correlates with Land Use Element
- Supports community design, health, equity, economic development, parks and recreation, noise, air quality, and sustainability



## Other Topics To Be Addressed in the Mobility Element

Circulation Network Parking Management

Streetscape Design

Sustainability

Health & Equity



## **Background**

- Transportation network relies heavily on arterial roadways to move travelers throughout the community
- Arterial network separating neighborhood streets limits connectivity for intracity multimodal travel
- The **pedestrian environment is uninviting** and makes walking difficult.
- Bicycle network is disconnected and limited outside of a few neighborhoods within central Palmdale
- The existing transit network is concentrated in a few areas, and difficult to access
- Most residents drive to work, and many have long commutes.



## **Existing Plans**

- Complete Streets Plan (2018)
- Bicycle Transportation Plan (2018)
- Safe Routes to School Master Plan (2019)
- Street Maintenance Policies and Procedures (2011)
- General Plan, Circulation Element (1993)
  - Establish, maintain and enhance a system of streets and highways to provide safe and efficient movement of goods and people
  - Reduce the # of trips and VMT by individuals to meet regional transportation and air quality goals
  - Encourage use of non-vehicular transportation
  - Promote opportunities for rail service to move goods, passengers, and commuters
  - Protect and promote a variety of air transportation services within the City of Palmdale



## Feedback from Community Engagement

#### **Key Concerns**

- High speeds present safety concerns for all modes of travel on Palmdale roads
- Existing infrastructure needs improvements and/or upgrades
- Palmdale Boulevard (Hwy 138) is a State Route and changes would require Caltrans coordination
- State Route 14 divides the community
- Traffic and congestion
- Limited entry/exit points in/out of city
- Heavy truck volumes on some arterials
- Negative perceptions around public transit
- Railroad tracks inhibit emergency access
- Limited mobility for senior citizens (ACCESS does not serve all parts of the City)
- Imbalance in citywide transportation investments
- Many residents have long commutes




## Feedback from Community Engagement

#### **Key Opportunities**

- Improve pedestrian safety and access across Palmdale roads
- Improve connectivity to retail and parks
- Improve access to existing hiking trails
- Improve access to social services in Palmdale and surrounding communities
- Improve access and connectivity to economic opportunities
- Expand local public transit service
- Expand bicycle network where appropriate
- Encourage walking and biking where appropriate
- Improve the comfort of bike paths and overall walkability
- Flexible on-demand paratransit service
- Improve passenger experience for existing AVTA transit riders
- Support transit-oriented vertical mixed-used and multi-family residential development
- Increase Metrolink Antelope Valley Line frequencies and service hours
- Future High-Speed Rail and passenger service to Palmdale Regional Airport







## Land Use, Community Design and Housing Policy Framework

#### Introduction

The City of Palmdale has embarked on a comprehensive update to its General Plan, called "Envision Palmdale 2045: A Complete Community," to create a forward-looking document that will serve as the blueprint for the City's vision through the year 2045. The goals, policies, and actions in the 2045 General Plan will serve as a compass for decision-makers and will shape future City plans and actions. This revised document will replace the 1993 General Plan.

This land use and urban design policy framework is an interim step in the General Plan Update process prior to drafting the elements. This framework highlights key outcomes and performance metrics and includes a draft policy framework that includes goals, policies, and implementation activities. This policy framework was developed by compiling feedback from community members, General Plan Advisory Committee members, Planning Commission, and City Council. This framework synthesizes critical issues and policy approaches by describing key strengths and opportunities, challenges, and threats.

#### Where We Are Now

The following section highlights strengths, opportunities, challenges, and threats that have been identified by the planning team throughout the course of the General Plan update process, as well as input heard from community members, that have shaped the Land Use policy framework.

Strengths. The natural environment is one of the most defining characteristics of
Palmdale. Community members exude pride and appreciation for the open space and
mountain views in Palmdale, expressing the desire for continued preservation through the
General Plan Update. Many community members speak to the small-town atmosphere in
Palmdale, which is unique for a community of over 150,000 people. Palmdale's
comparatively affordable housing allows residents a chance for homeownership. In
addition to Palmdale's physical characteristics, it is home to some of the most innovative

# Policy Frameworks = An Interim Step

- These are initial, general ideas for policy direction
- This is not an exhaustive list of policies or measures but rather, ideas we want you to review and react to
- Additional policies + measures will be included in the General Plan



## **Framework Structure**

#### **Outcomes**

- Statement describing where we want to be in
- 2045

#### Goals

- A general expression of community values
- and direction, expressed as ends

#### ► Policies + Measures

**Policies**: A specific statement that guides decision—making

**Measures:** An action, partnership, or program that carries out a policy

#### **Performance Metrics**

Data used to measure progress

#### **Targets**

Level of performance to measure implementation



## **Desired Land Use + Housing Outcomes**

Balanced Jobs and Housing Growth

Promote mixed income and affordable housing

Walkable, complete, "20-Minute"
Neighborhoods

Transit-Oriented
Community around
the Station

More Housing Options, Especially Downtown

Expansion of
Aerospace, Light
Industrial, Film, &
Office Uses



## **Land Use Goals**

Pedestrian-oriented, human-scale, welllandscaped streets

Activated Palmdale Boulevard

Improved
Connectivity in
Existing
Neighborhoods

Improved Economy
with more jobs
through
Industrial/Office Uses

Reconceive Antelope Valley Mall Range of Housing Opportunities/Types

Maintain Rural Character

Plant 42 Buffer

Transit-oriented community near High-Speed Rail

Health and Wellness Districts **Complete Neighborhoods** 

**Educational Districts** 

**Urban Core Infill** 

**Village Centers** 



### Pedestrian-oriented, human-scale, well-landscaped streets

- Require new homes developed with a primary entryway and windows facing the street
- Strongly encourage new subdivisions and master planned projects include diversity of housing types and architectural styles
- In new small-scale housing design site plans provide amenities and integrate walking and bicycling







## Improve connectivity in existing neighborhoods

- **Pedestrian/bicycle connections to trails** and open space where appropriate
- Key boulevards and neighborhoods connectors to be redesigned, constructed, and operated as multimodal boulevards
- Introduce **new trails systems** connecting to the regional system
- Work towards 90% of residents living within ¼ mile walking distance of a park, school, or trail.







#### **Activated and attractive Palmdale Boulevard**

- Revitalize key nodes and **frontages** to enhance economic viability
- Consider pursuing a long-term take-over of the street's right-of-way
- Support new nodes of neighborhood-serving mixed-use activity at 40<sup>th</sup> and 47<sup>th</sup> streets east
- Revitalize and activate existing commercial shopping centers along the corridors
- Allow construction of narrow, pedestrian-oriented
   frontage roads to create a buffer from Palmdale Blvd
- Require new development or major additions to provide street trees facing Palmdale Blvd
- Create new places for recreation and gathering along
   Palmdale Blvd





## **Land Use Goals Overview**

**POLL** 

Transit-oriented community near High-Speed Rail

Activated Palmdale Boulevard

Improved
Connectivity in
Existing
Neighborhoods

Improved Economy
with more jobs
through
Industrial/Office Uses

Reconceive Antelope Valley Mall Range of Housing Opportunities/Types

Maintain Rural Character

Plant 42 Buffer

Pedestrian-oriented, human-scale, welllandscaped streets

Health and Wellness Districts

**Complete Neighborhoods** 

**Educational Districts** 

**Urban Core Infill** 

**Village Centers** 



# **Mobility Outcomes**

Reduce severe injuries and fatal collisions

More equitable and reliable access

Increase walking, biking, transit, and shared rides

Reduce vehicle miles traveled (VMT)

Increase quality of life and economic competitiveness



#### **Performance Metrics**



#### Access

Walk time to parks, recreation centers, and trails

Transit time to grocery stores and social services



#### **Collisions**

Downward trend in severe injuries and fatalities

High injury intersections redesigned for safety



# Vehicle Miles Traveled

Non-drive-alone mode share (walk, bike, transit, shared trips)

Decreased distance for home-based drive-alone trips



#### **Quality of Life**

Reduced average commute time

Reduced Green House Gas (GHG) emissions



# **Mobility Goals**

Safe and comfortable travel for all modes, ages, and abilities

Provide affordable, equitable, and efficient access to opportunities

Foster a more active and vibrant downtown

Accommodate future travel growth and existing demand

Protect and reduce impacts to the environment

Implement innovations and regional projects in line with City's vision

**Enhance quality of life** and public health



#### Safe, comfortable transportation system for all travelers

- Design and maintain the public right-of-way through a complete streets approach that facilitates safe, comfortable, and efficient travel for all roadway users.
- Use a systemic safety approach to proactively identify opportunities to improve safety where conflicts between users exist.
- Complete and regularly update a Local Road Safety Plan that identifies a High Injury Network and **location-specific improvements**.
- Prioritize safe routes for vulnerable roadway users
- Revise, adopt, and implement the Draft Complete Streets Plan, and Draft Palmdale Bicycle Transportation Plan
- Develop and adopt a Vision Zero policy and action plan

# **Legislation to be addressed:**

 AB 1358 – The Complete Streets Act (2008)



#### Accommodate future growth and maintain level of service

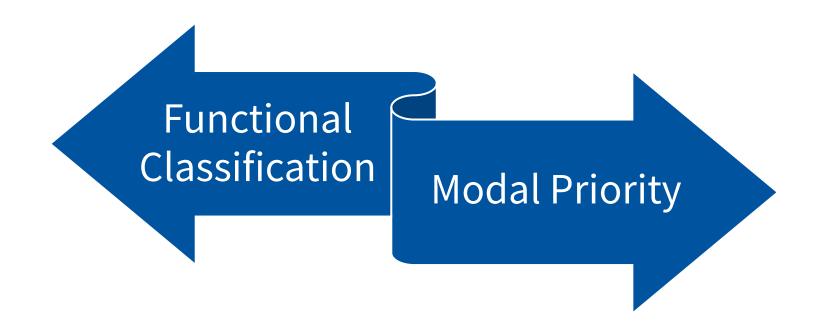
- Classify streets based on their modal purpose and land use context.
- Prioritize safety, operations, and comfort for active and transit modes on streets that have been identified as part of the multimodal network.
- Prioritize safety and mobility for non-motorized modes in all intersection designs.
- Emphasize multimodal solutions for traffic operations to address vehicle delays.
- Establish development review guidelines that define transportation analysis and site design requirements to address multimodal access needs and connections to the surrounding street and mobility network.
- Establish transportation analysis guidelines for large developments to construct or **fund multimodal improvements and congestion management** strategies in correlation with traffic impact analysis.

### **Legislation to be addressed:**

- SB 375 Sustainable Communities and Climate Protection Act (2008)
- SB 743 LOS to VMT (2013)
- Update of circulation map



### **Comparing Classifications**





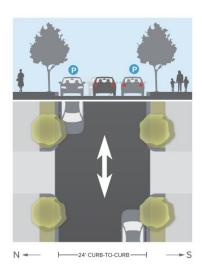
#### **Typical Functional Classification**

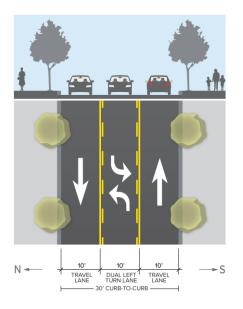
**Local:** Provides access to adjacent land uses exclusively.

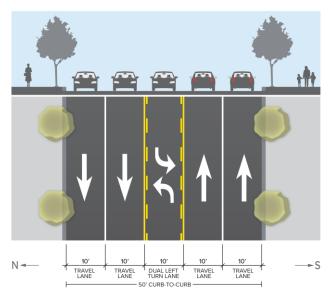
**Collector:** Connects local streets with arterials and provides access to adjacent land uses; balancing mobility with access.

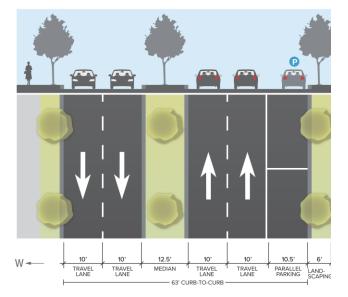
**Arterial:** Mobility with access to collectors, some local streets and major traffic.

**Expressway:** Mobility with more frequent access to arterial streets than a freeway, but no direct land access.











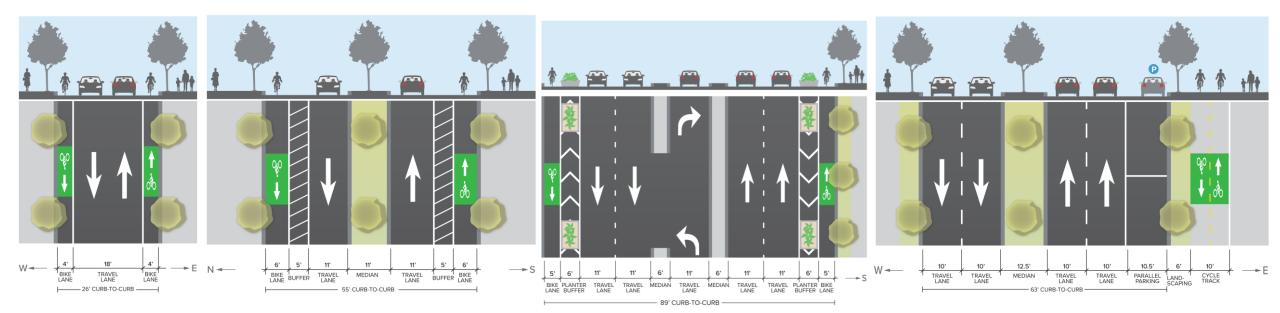
# **Modal Priority**

**Neighborhood:** Local streets designed for safe mobility where we live

**Connector:** Arterials or collector streets that connect links in the regional or multimodal network.

**Multimodal:** Arterials or Collectors that can shift focus to support safe mobility by many modes.

**Regional:** Arterials identified to carry traffic to, from, or through Palmdale.





### **Mobility on Palmdale Boulevard**

- Focus on multimodal connectivity along a commercial corridor
- Primary Mixed-Use corridor within Palmdale
- Connects Downtown and Medical district to the west to the parallel Midtown District east of 10<sup>th</sup> Street East
- Opportunity to support people traveling by all modes on and through the mixed-use corridor
- Separated bicycle facilities create a comfortable environment for people bicycling, and allows for access to local destinations

#### **Existing Condition**

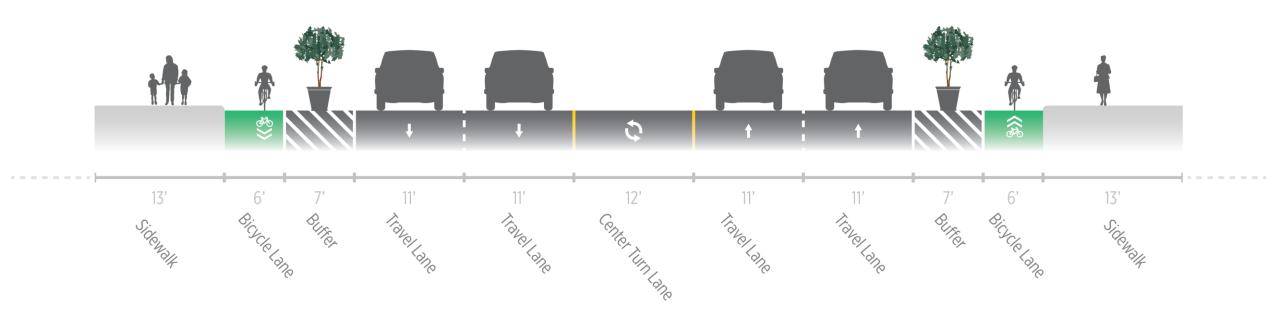




#### **Mobility on Palmdale Boulevard**

#### **Multimodal Street**

**Proposed Bicycle Configuration for Palmdale Blvd** 





# **Mobility on 10<sup>th</sup> Street West**

- Focus on multimodal connectivity along an existing bus route
- Primary transit corridor within Palmdale
- Provides access to key shopping and retail destinations
- Adequate shelter at bus stops helps improve visibility of transit services and creates a more comfortable experience for passengers.

#### **Existing Condition**

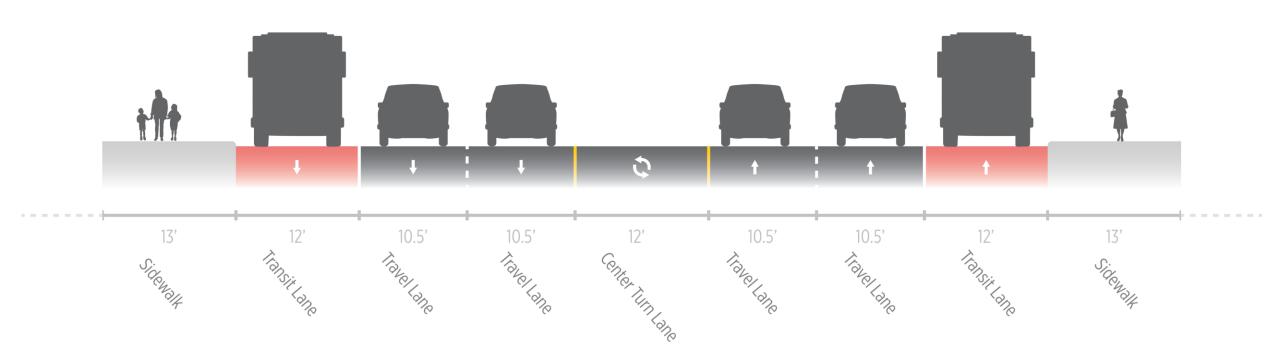




# **Mobility on 10<sup>th</sup> Street West**

#### **Multimodal Street**

**Proposed Transit Configuration for 10th Street West** 





#### Access to employment centers and essential services

- Make public transit a convenient and reliable option for daily trip making
- Encourage investments and Capital projects that reduce first/last-mile barriers to transit stops
- Prioritize investments that improve access to high quality jobs
- Work with AVTA to enhance the deployment of transit services including increased frequency and service spans.
- Work with Metrolink to increase the frequency of on-peak services and later service hours
- Work with transit providers to improve delivery of transit service and information
- Work with large employers to implement programs that expand access to non-drive alone commute options for all commuters, including hourly staff and contract workers

#### **Legislation to be addressed:**

• SB 32 – Global Warming Solution Act (2006)



#### Transportation system that fosters a vibrant downtown

- Encourage wider sidewalks and plazas in a manner that **enhances placemaking, improves public safety, and supports local business**
- Promote and support creative and flexible approaches to parking, including maximizing use of existing public supply and sharing between uses to create a "park once environment"
- Enhance the safety and comfort of existing crossings, and reduce the distance between crossings
- Implement streetscape design that improves the pedestrian environment and appearance of downtown corridors.
- Create a permanent program that reallocates excess public right-ofway and off-street parking for the use of local restaurants and cultural programming
- **Balance** development intensity and roadway capacity

# **Legislation to be addressed:**

- SB 375
- SB 743



Provide affordable, equitable, and efficient access to opportunities

Safe and comfortable travel for all modes, ages, and abilities

Accommodate future travel growth and existing demand


Protect and reduce impacts to the environment.

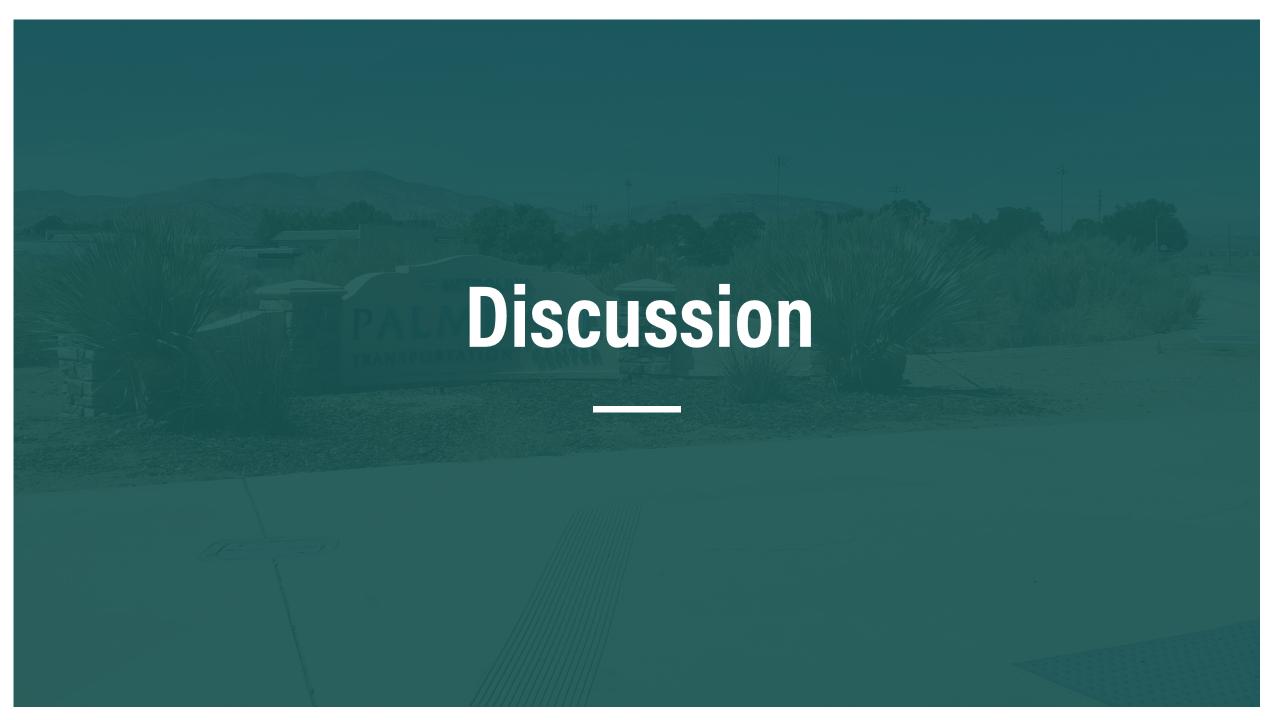
Foster a more active and vibrant downtown.

Enhance quality of life and public health.

Implement innovations and regional projects in line with City's vision

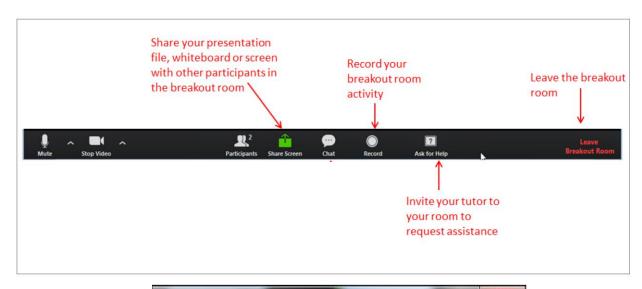


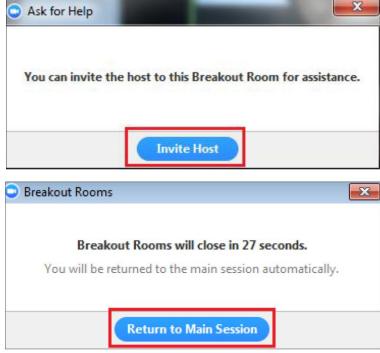




#### **Breakout Rooms**

- Breakout rooms allow participation from more people during a large meeting
- The meeting "host" will invite you and may set a timer, broadcast announcements, or pop-in to help
- "Participant" controls looks very similar to those in main session
- Brief disconnection then reconnected into the new breakout room






### **Small Group Instructions**

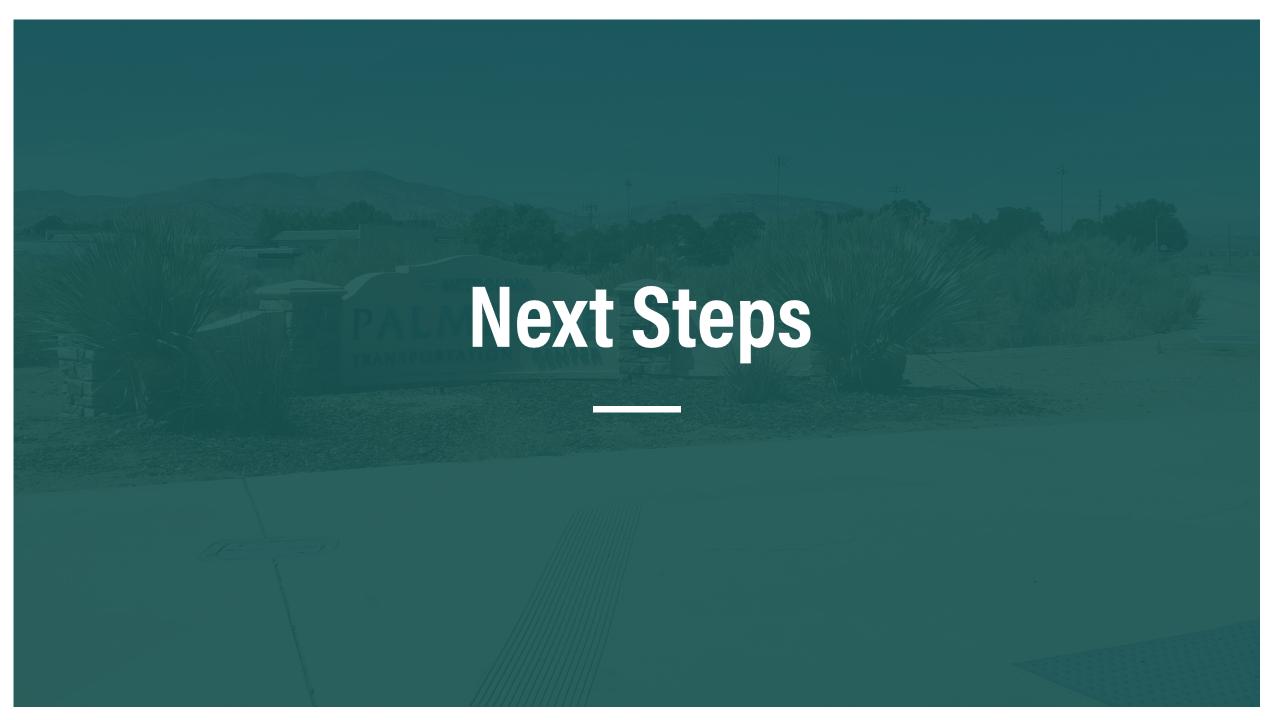
- Introductions
- Questions for clarification
- Discuss each question (5-15 min each)
  - Are there any outcomes we should consider?
  - Are there any policy ideas that we should consider?
  - Of the policy ideas, which resonate the most?
  - Is there anything else you'd like to share about these topics?
- Consensus is NOT required
- Facilitator will record all comments





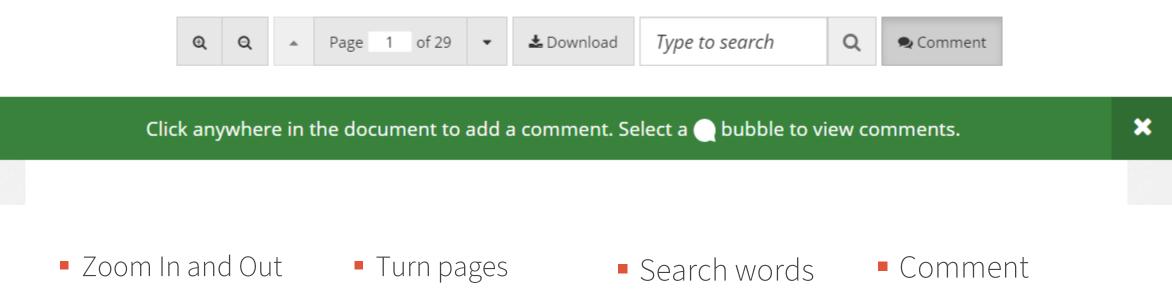


You can also email generalplan@cityofpalmdale.org



# **Ongoing Feedback**

Policy Frameworks will be available on the website to provide direct feedback

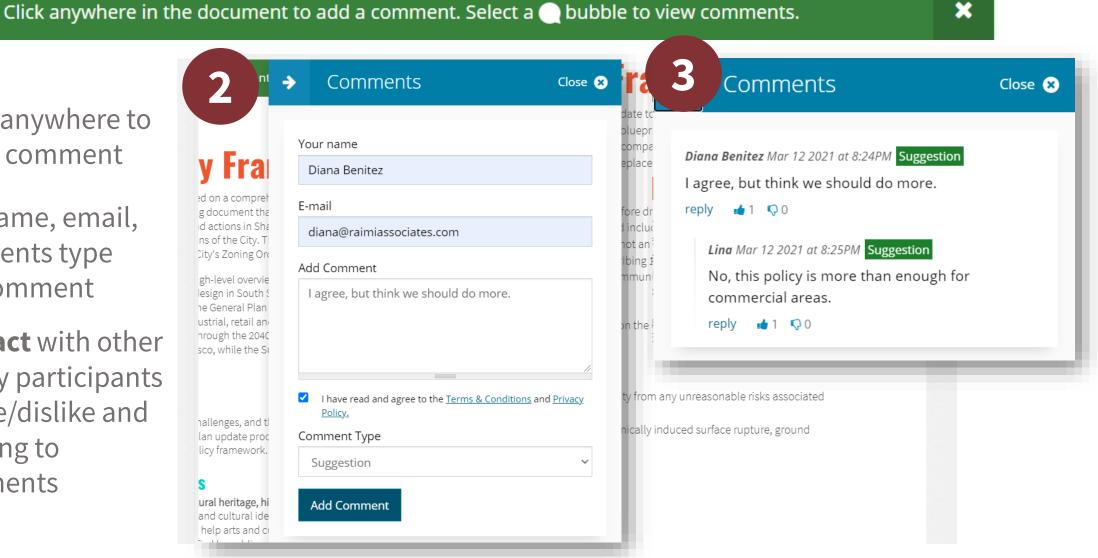




#### **Policy Framework - Comments**

1. Click anywhere to add a comment

- 2. Add name, email, comments type and comment
- **Interact** with other survey participants by like/dislike and replying to comments



### **Upcoming Policy Framework Meetings**

All Meetings will be virtual from 6:30-8:30 pm

- Thursday, August 5th Economic development and military readiness
- Wednesday, August 11th Health, environmental justice, equity, parks + public facilities
- Thursday, August 12<sup>th</sup> Planning Commission Update\*
- Tuesday, August 17<sup>th</sup> City Council Update\*



<sup>\*</sup> Hybrid meeting held at City Hall

#### **Upcoming Events and Next Steps**

Mar - Nov 2021

General Plan+ EIR
Preparation

*Jun – Aug 2021* 



Policy Frameworks
Joint GPAC/Public
Workshops

Sep - Dec 2021



Prepare Draft General Plan + EIR

Jan - May 2022



Public Review and Adoption of the General Plan



# Thank you!

**City of Palmdale** 

Phone 661-267-5200

generalplan@cityofpalmdale.org